

100 Republican Alley Vacation

City Council Transportation Committee Meeting September 14, 2010

Runberg Architecture Group, PLLC | One Yesler Way, Suite 200 | Seattle, WA 98104 | t: (206) 956-1970

Contents

- 3 Time Line
- 4 Location & Neighborhood Context
- 5 Alley Vacation Summary
- 6 Public Benefit Summary
- 7 Site Plan
- 8-9 Floor Plans
- 10-13 **Public Benefit #1 Setbacks**
- 14-15 **Public Benefit #2 Plaza**
 - 16 Public Benefit #3 Activated Streetscape
 - 17 Public Benefit #4 Stormwater Controls

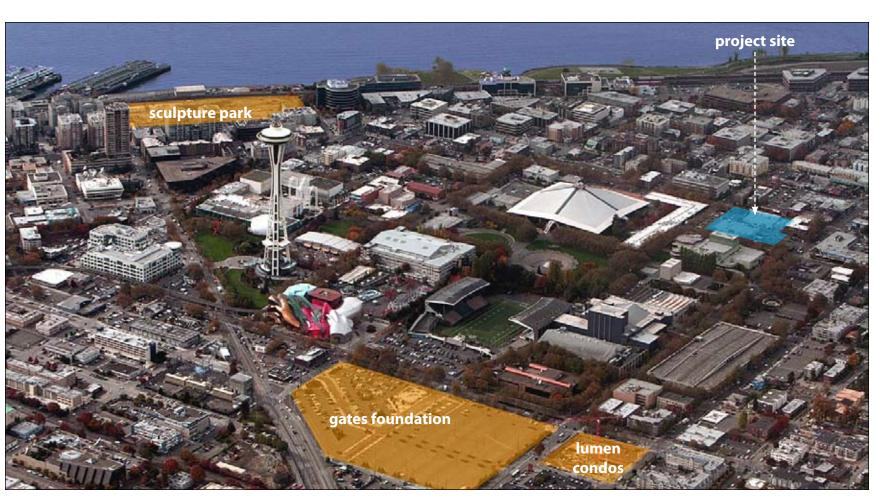
Appendix

- 18 Existing Alley Conditions
- 19 Proposed Alley Function
- 20-21 Streetscape Elements

Project Team

Architect Runberg Architecture Group, PLLC Civil Enginer KPFF Civil Engineering Landscape Design The Berger Partnership

Developer Burkheimer Management Project Management Keller, CMS





Neighborhood Meetings

Uptown Alliance February 12, 2009 May 14, 2009

Queen Anne Community Council

February 23, 2009 May 18, 2009 July 1, 2009

Seattle Center Staff March 4, 2009

Design Review Board

Early Design Guidance March 3, 2009

Recommendation Meeting July 15, 2009

Alley Vacation / Contract Rezone

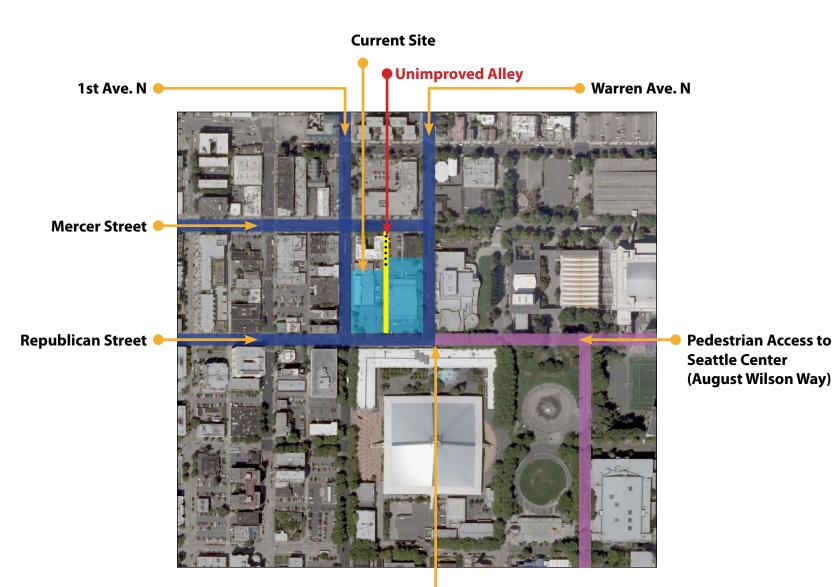
Design Commission April 2, 2009

Design Commission May 21, 2009

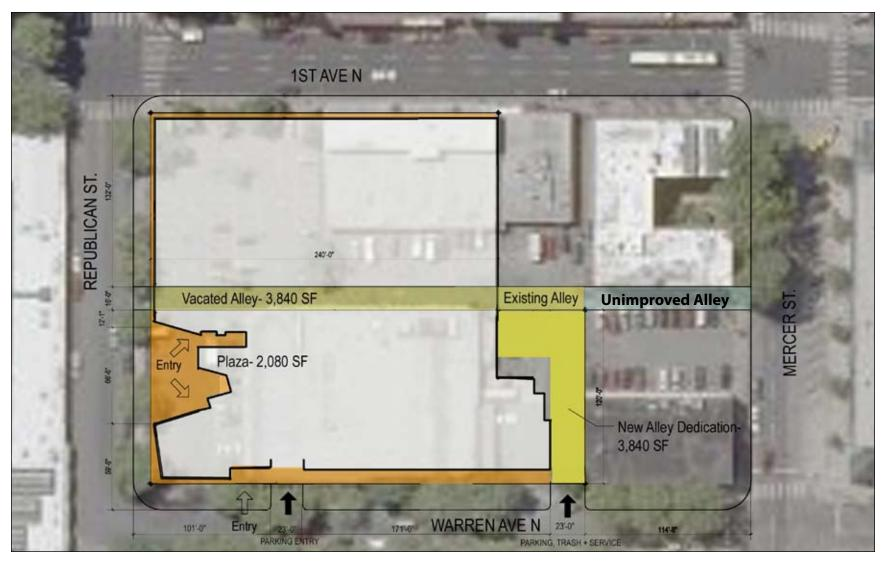
Hearing Examiner - Contract Rezone January 26, 2010

City Council Council of the Built Environment April 2, 2010 **City Council - Rezone Approval** April 19, 2010

City Council Transportation Committee September 14, 2010

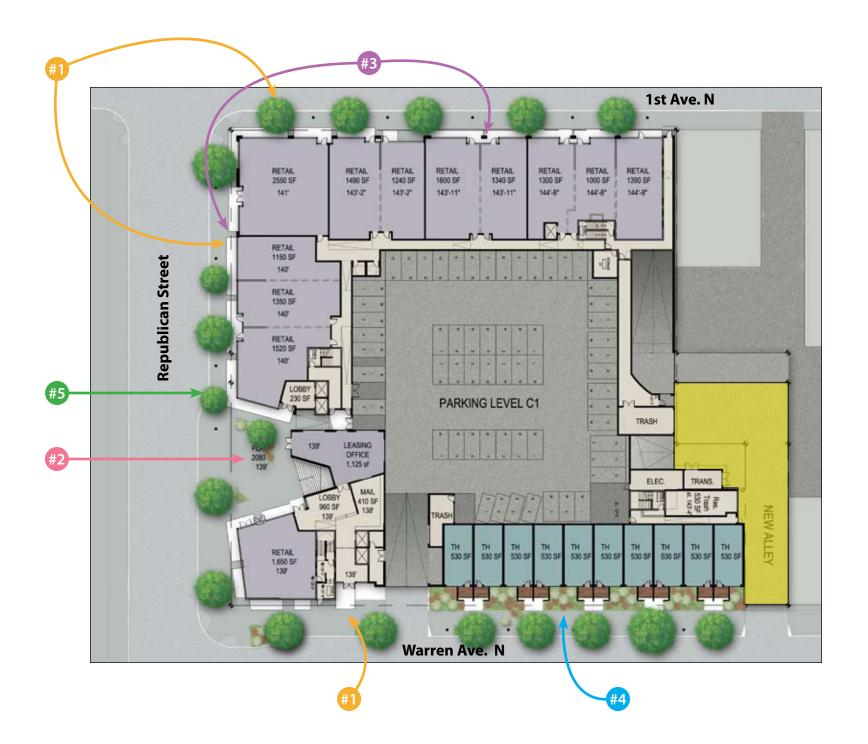


NW Entry Portal to Seattle Center



*See Appendix for additional diagrams of proposed alley use

Public Benefit	DESCRIPTION	Existing	Required	Proposed	
#1	Voluntary Building Setbacks Minimum 3'-0" Setback along 1st Ave Minimum 3'-0" Setback along Republican 10'-0" Setback along Warren Ave Upper Level setbacks	varies O LF n/a O LF n/a	0 SF 0 LF 0 LF 0LF 0 SF	as follows 3' min 8' max 3' min Plaza depth 10' setback 52,850 GSF	
2	Public Plaza Integrates design with the new Theater Commons @ Seattle Center	0 SF	0 SF	2,000 SF	
3	Streetscape Amenities Bike Racks Uptown Lighting Standards Uptown Banners	0 0 0	0 0 0	4 14 4	
4	Sustainable Stormwater controls Visual display of stormwater controls via daylit raingarden	none	no	Yes, raingarden on Warren Ave.	
\$	Reduce curb cuts around site Increase continuous pedestrian frontage by consolodating curbcuts around the site.	3 curb cuts	n/a	2 curb cuts	
	#1 Republic #5 #3	an Street			Warren Ave.

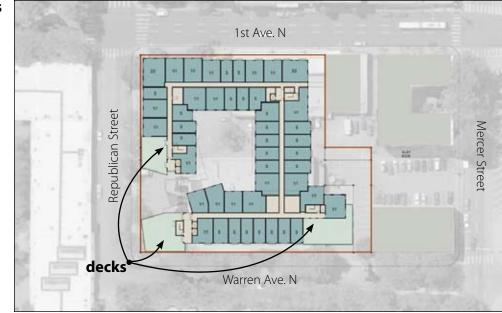


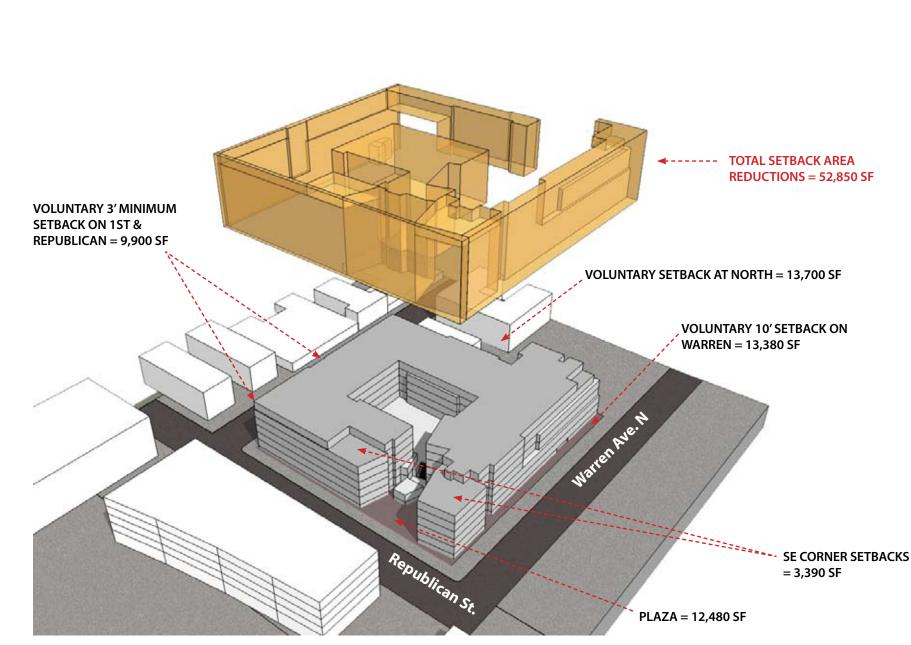


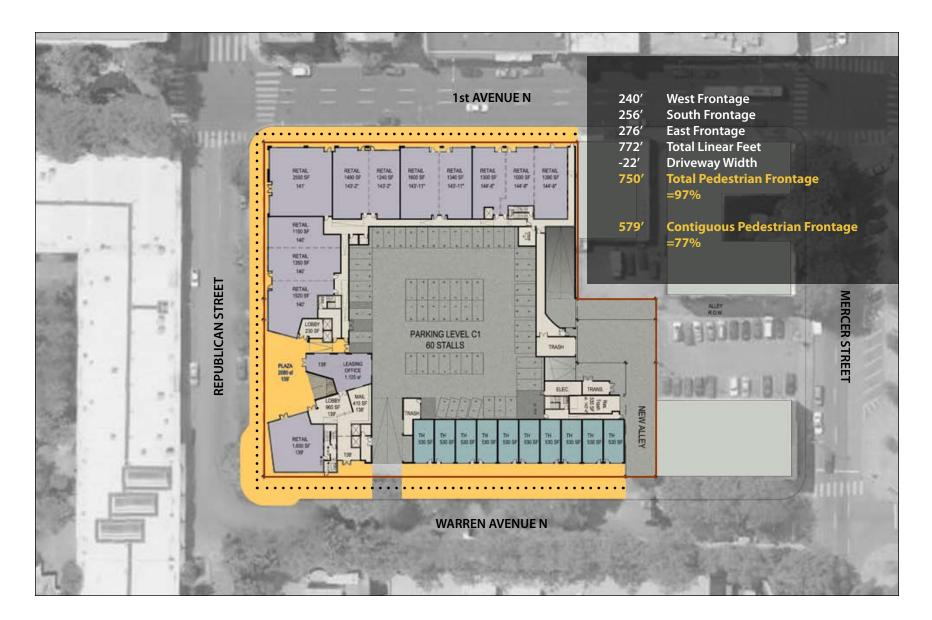















Existing Conditions



Proposed Sidewalk Condition



Proposed Sidewalk Perspective View



SE corner



Plaza connection to August Wilson Way / Seattle Center

View towards the site from August Wilson Portal





PUBLIC BENEFIT #2 • PUBLIC PLAZA: 3D VIEW




Republican Street



PUBLIC BENEFIT #4 • STORMWATER:





View of Alley from Mercer Street | looking South



View of Alley from Republican Street | looking North

